

## **International Flood Initiative**

International Workshop WATER AND DISASTERS 11-12 December 2004 The University of Western Ontario London, Ontario, Canada

Andras Szollosi-Nagy UNESCO International Hydrological Programme Division of Water Sciences

#### Major floods and droughts worldwide in 2002



- □ Urban expansion taking place downward → Underground flood risk
- □ Recent developments → Long term risks are not experienced

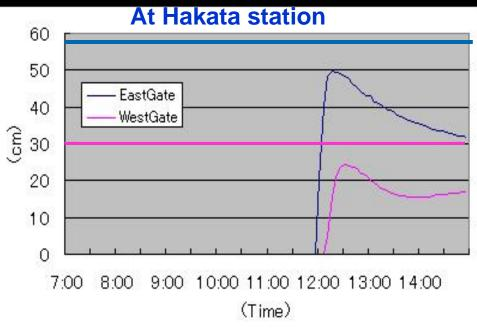



Volume of water entered into underground space:

•2,017 m3 (simulated volume)
•1,320 m3 (total pumped water station)



#### **Fukuoka simulation**





#### **CENTRAL TENET**

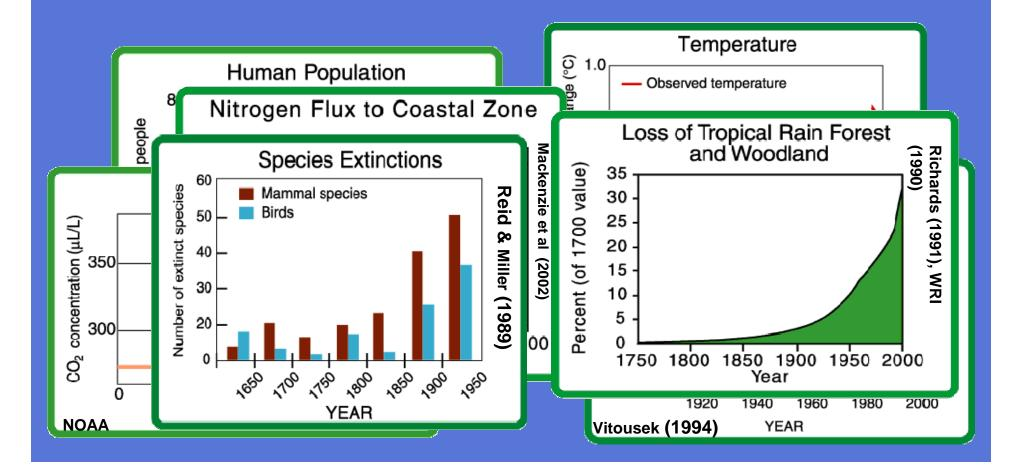
Humans are changing the global water system in a globally-significant way

without.....

adequate knowledge of the system and thus its response to change

# CHANGE What is Global Change?

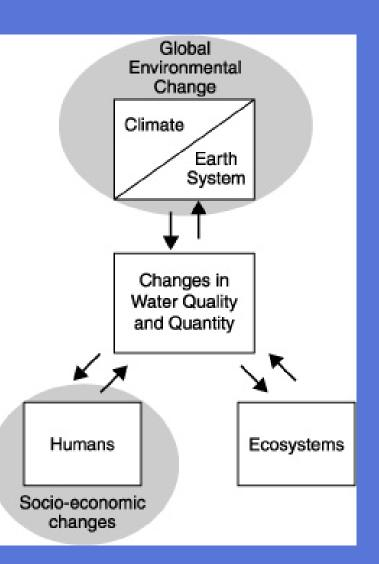
- Global Change is more than Global Climate Change
- It has natural PLUS human/social dimensions
- A constellation of changes, many global in domain For example, we see large changes in:



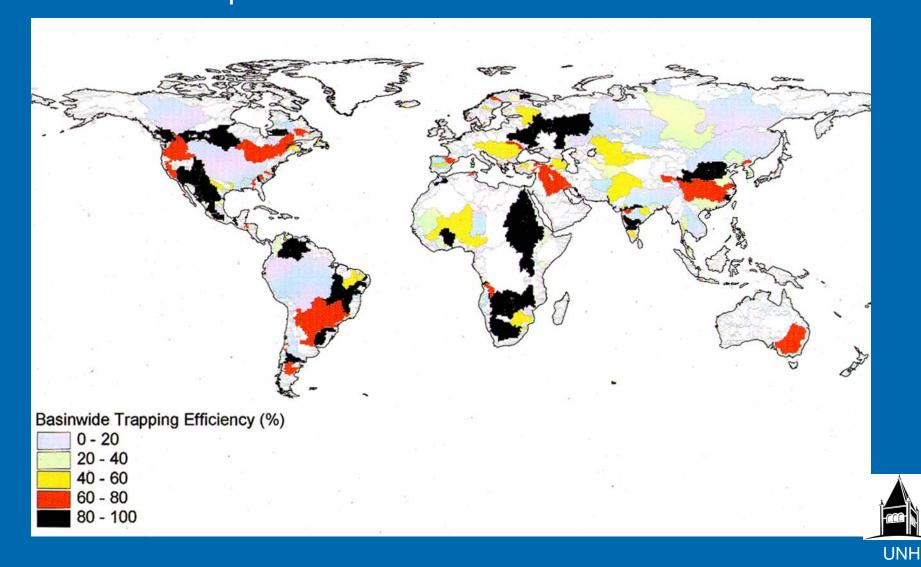


### The Global Water System

Water *Cycling* Deeply Embedded in Earth System
Interconnections are Strong
Change to One Part Reverberates Throughout



## Human Fingerprint on Land-to-Ocean Linkages --Intercepted sediments that "nourish" our coastlines

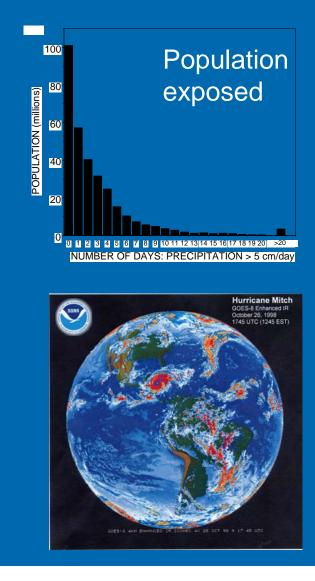


Vörösmarty et al. 2003

#### Water Means Hazards, Too •Will climate become more variable? •Will people move into harm's way?





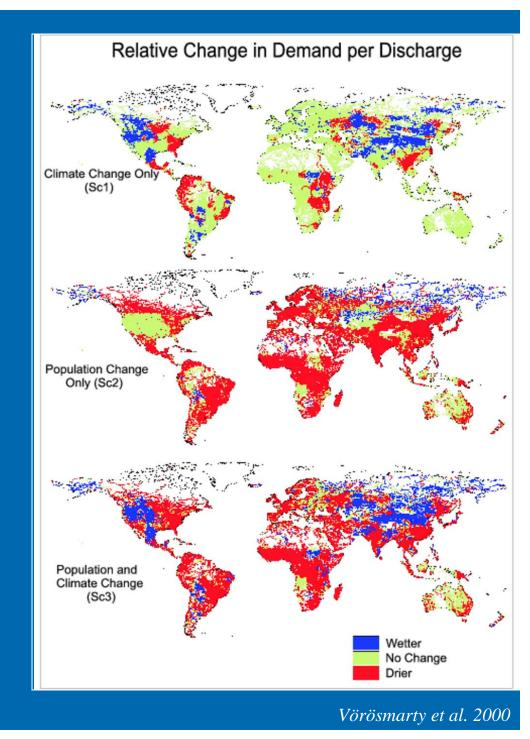


#### Water Stress Changes to 2025

 80% of future stress from population

 & development,
 <u>not</u> climate change!

• Correct Priorities? 85% US global change research funding to climate and carbon

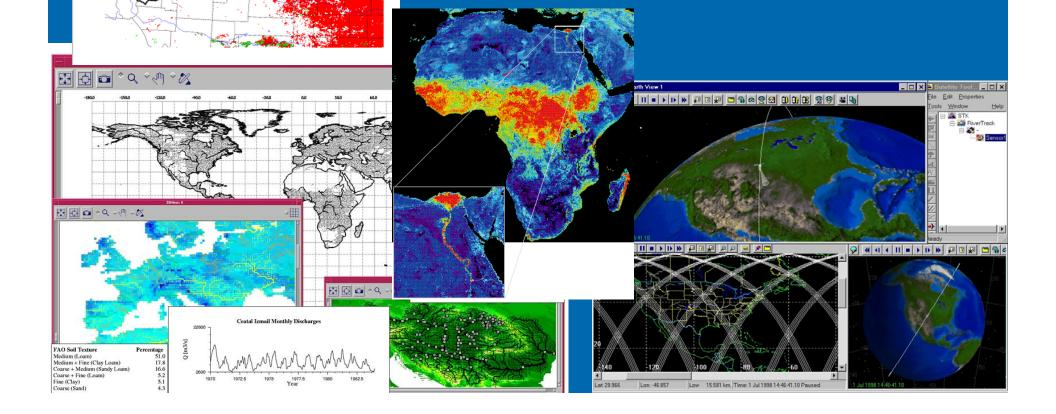






High Technology Earth Systems Tools •Satellite data •Simulation models •Geospatial analysis tools

#### They show promise but.....



**IGER/SHIF** Initiative

TIGER/SHIP is a concrete step to implement the outcome of the Johannesburg Summit, focusing on Space – Water - Africa



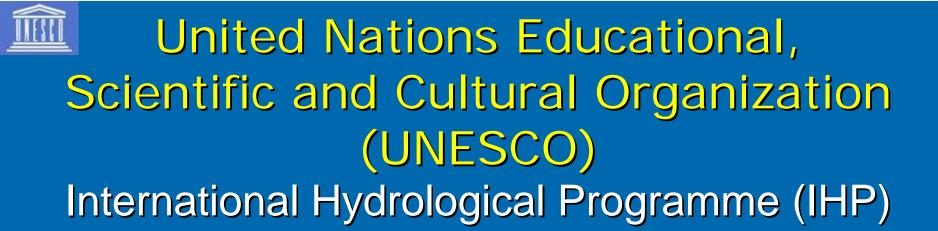
## Need for a new initiative


2002 World Summit on Sustainable Development (Johannesburg)

2003 3<sup>rd</sup> World Water Forum (Kyoto, Shiga & Osaka)



 Necessity to improve risk management measures, technologies and capacity building relevant to flood-related disasters

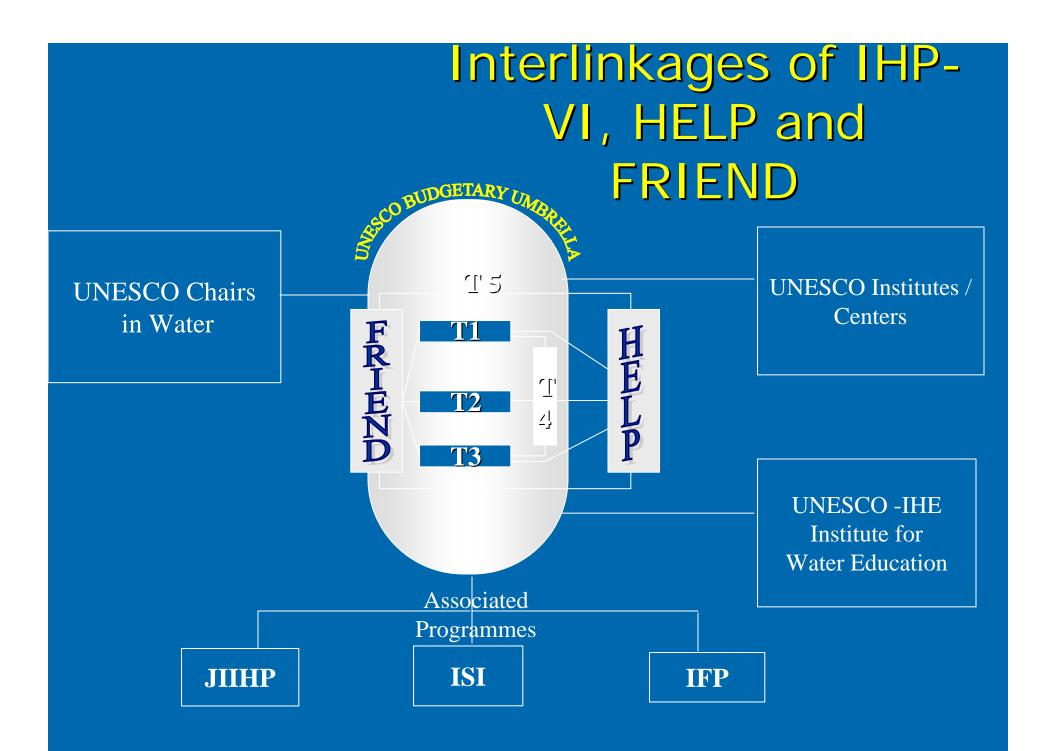




# WATER INTERACTIONS: SYSTEMS AT RISK AND SOCIAL CHALLENGES

## Plan for the International Hydrological Programme of UNESCO Phase VI

(2002-2007)






# The UN inter-agency International Flood Initiative /Programme

Mission Statement:

The International Flood Initiative promotes an integrated approach to flood management in order to maximize the long-term net benefits of floods and minimize the loss of life, goods and other assets that result from floods.





### **Guiding Principles**

- Living with floods
- Interdisciplinarity
- Empowered participation
- International and Regional cooperation
- Science and technology for flood management

### **Strategic Activities**

- Research
- Training
- Information networking
- People networking for good governance
- Technical assistance

Flow Regimes from International Experimental and Network Data

> An International Collaborative Study in Regional Hydrology

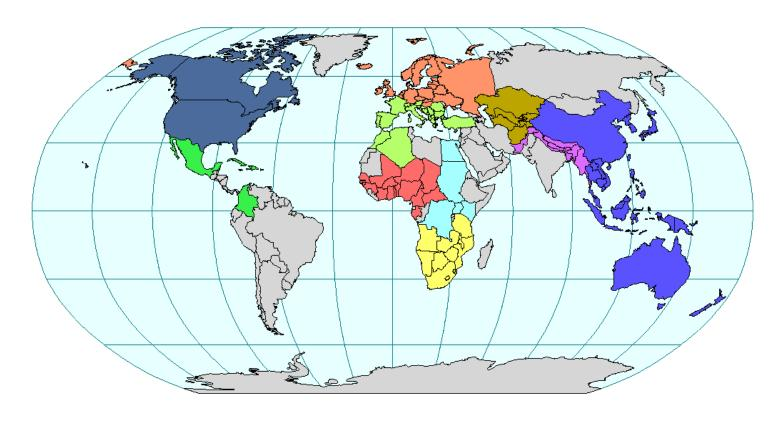








#### FRIEND-AGLOBAL PROJECT







# Hydrology for the Environment, Life and Policy (HELP)

To deliver social, economic and environmental benefit to stakeholders through sustainable and appropriate use of water by directing hydrological science towards improved integrated catchment management basins



## HELP PILOT PHASE DRAINAGE BASINS



- Evolving HELP Basin
- Proposed HELP Basin

North and Central America

17. Lake Ontario (USA, Canada)

22

19

**1**8

• 21

- 18. Red-Arkansas/Little Washita (USA)
- 19. San Pedro (USA, Mexico)
- 20. Luquillo Mountains (Puerto Rico)
- 21. Panama Canal (Panama)
- 22. Yakima (Washington, USA)
- 23. Hudson (NY &NJ, USA)

#### South America

24. Rio Jau and/or Rio Branco or Ji-parana (Brazil) 25. Rio Jequetepeque (Peru)

Africa Europe 12. Herault (France) 13. Danube (5 countries in Europe) Australasia 14. Spree-Havel (Germany) 15. Upper Severn (UK) 16. Thames (UK)

• 16

Middle East (None)

• 24

• 25

#### 1. Olifants (South Africa, Mozambique) 2. Thukela (South Africa)

• 9

• 10

- 3. Motueka (New Zealand)
- 4. Mount Lofty (Australia)
- 5. Murrumbidgee, sub-basin
- of Murray Darling (Australia)

#### Asia

• 11

6. NE of Thailand and Vietnamese Delta, sub-basins of Mekong (6 countries in Asia) 7. Subernarekha (India) 8. Yasu or Tama (Japan) 9. Aral Sea (Central Asia) 10. Walawe (Sri Lanka) 11. Tarim (China)



## Where is the Initiative heading?

- The Initiative is to be launched at the UN World Conference on Disaster Reduction, Kobe, Japan on 18-22 January 2005
- The planned International Centre for Water Hazard and Risk Management (CHARM) under the auspices of UNESCO --hosted by the Public Works Research Institute (PWRI) in Tsukuba, Japan-- is expected to be a global facility responsible for the Initiative



# The International Centre For Water Hazard and Risk Management under the auspices of UNESCO

(UNESCO-CHARM)



## **Framework of UNESCO-CHARM**

- The new Centre will be established within PWRI as a global centre under the auspices of UNESCO (Category 2) in autumn 2005
- The new Centre will be collaborating with the UNESCO-IHP networks, relevant UN agencies and other key institutes & organizations of the world
- The new Centre is expected to be a global facility responsible for the International Flood Initiative



## A Blueprint of the Centre Building











International Hydrological Programme